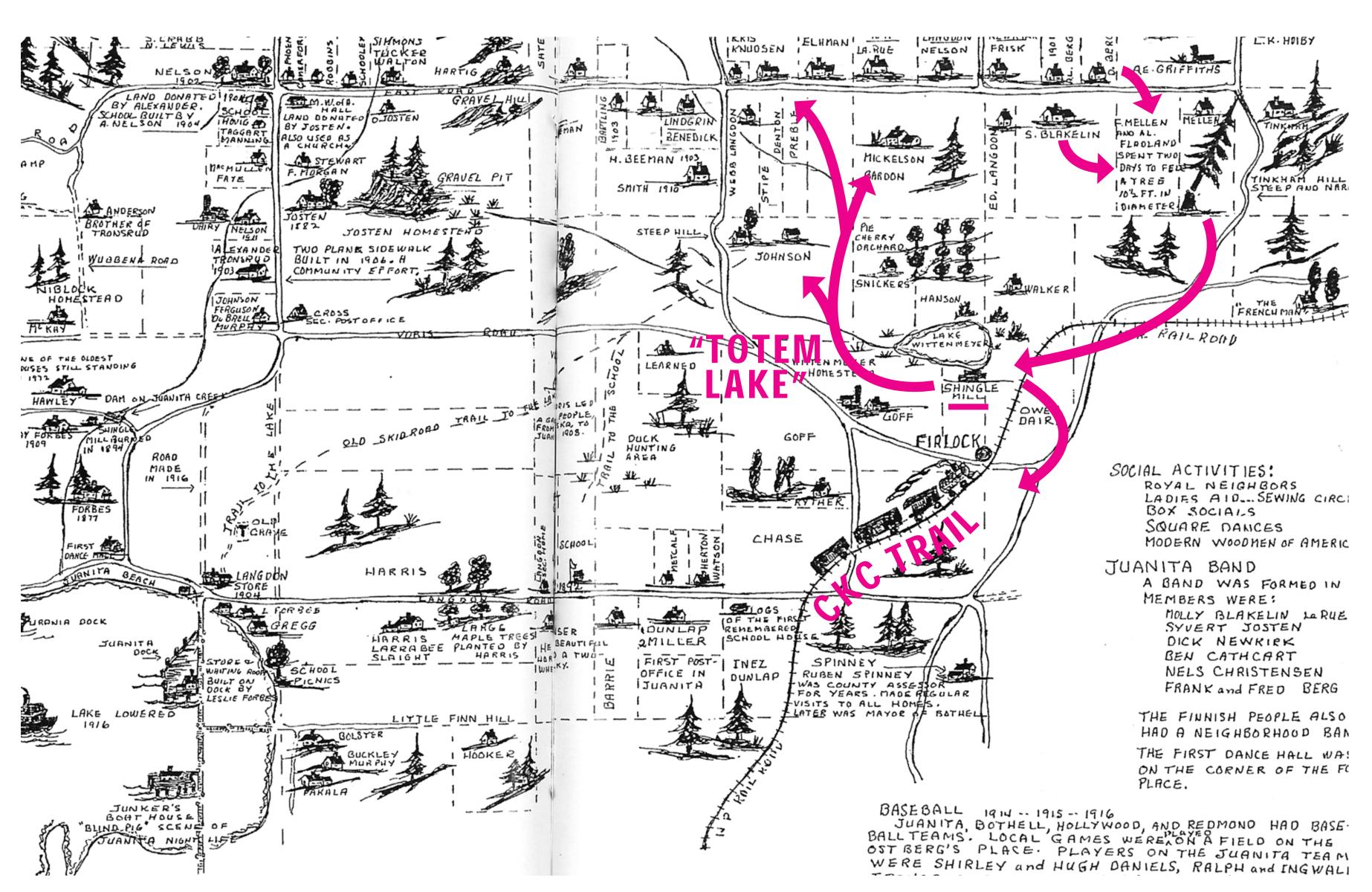
# TOTEM LAKE PUBLIC ART

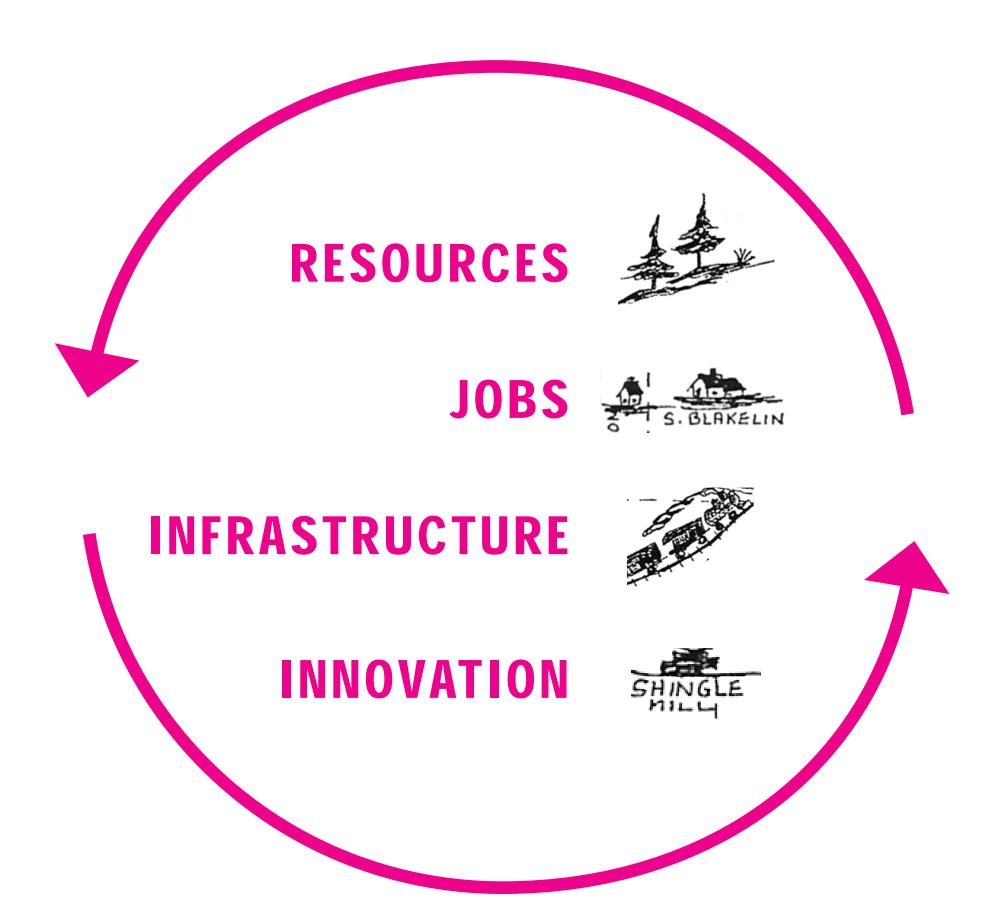
### Local Identity - Stories of Transformed Landscapes and Communities



"Juanita: Remember When" map drawn by long-time resident Ruth Nelson in the 1970's.

### Share your stories with us!!!





#### Landscapes Shaped by Infrastrtucture



#### Transformation / Succession / Evolution







From forest to urban center








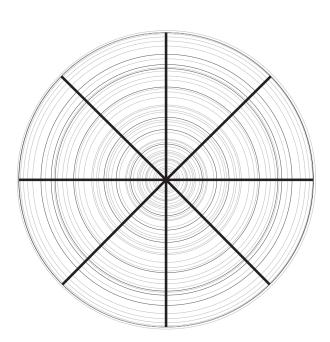
## TOTEM LAKE PUBLIC ART

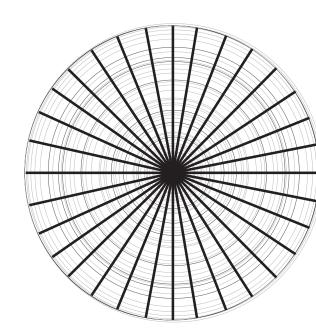
## Local Identity - Stories of Transformed Landscapes and Communities

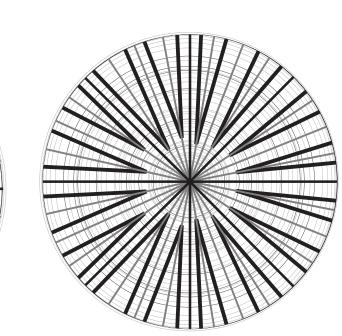
How trees become shingles / How forests become cities

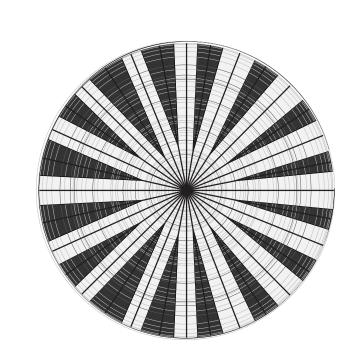


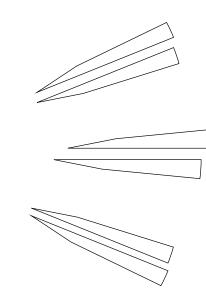
















#### Potential Forms from Process





Meh

Like It!

# TOTEM LAKE PUBLIC ART

## Concept: "All That Glitters" (valuing infrastructure)

Existing Significant Infrastructural Gateways








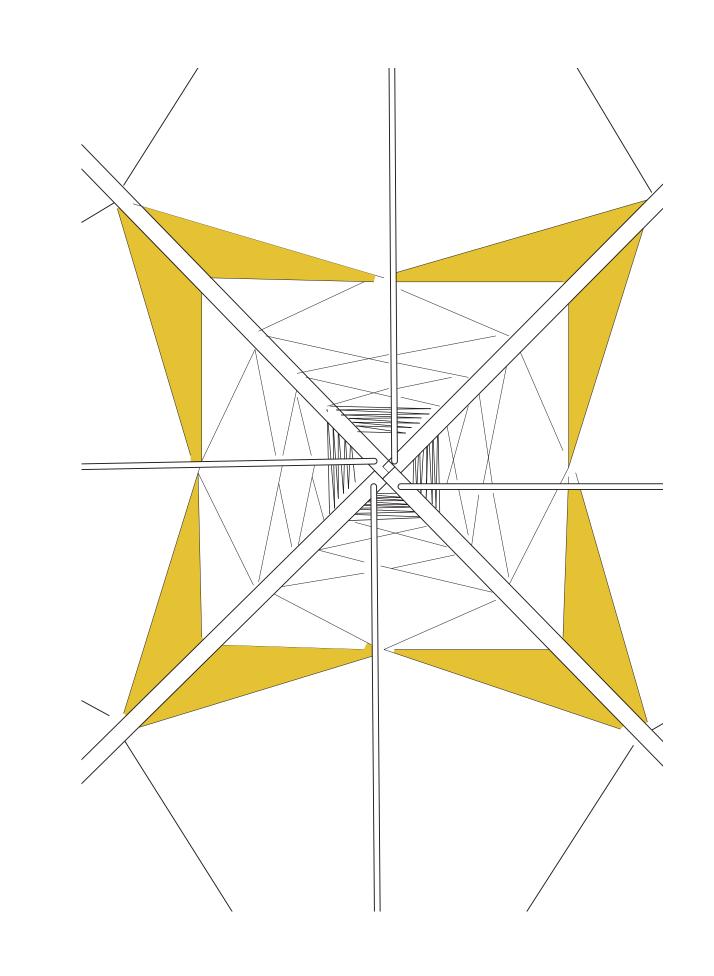






Experience Related to Value - Potential Graphics, Forms and Installations









Like It! Meh

Like It! Meh

Like It! Meh