# 85th SAP Civic Working Group Meeting 5/9/2022

Allison Zike, AICP Senior Planner City of Kirkland

**Joel Pfundt** Transportation Manager City of Kirkland

**Ariel Taylor** Government Relations Officer Sound Transit



**Diana Giraldo, PE** Design Project Manager WSDOT I-405/SR 167 Program

David Gerla, PE Deputy Design Manager WSDOT I-405/SR 167 Program

Karl Westby Senior Traffic Manager WSDOT I-405/SR 167 Program



### **Outreach**

### 2018

- ✓ Kirkland Transportation Commission
- ✓ Kirkland City Council Ad Hoc Committee
- ✓ Kirkland City Council Study Session
- ✓ 4 stakeholder workshops

SDOT

2

✓ Open house



#### 2019

- ✓ 6 Kirkland neighborhood briefings
- ✓ Kirkland Alliance of Neighborhoods
- ✓ Kirkland Transportation Commission
- ✓ Open house
- ✓ Kirkland City Council Ad Hoc Work Group
- ✓ Kirkland Transportation Commission
- ✓ Kirkland City Council

### 2020

- ✓ Sound Transit BRT online open house
- ✓ 1 Kirkland neighborhood briefing
- ✓ Kirkland Planning/Transportation Commissions

### 2021

✓ Kirkland City Council

### 2022

- ✓ Voluntary Submitters Meeting
- ✓ Eastside Transportation Association briefing
- Highlands Neighborhood Association briefing
- Voluntary Proposers Meeting



# **Future outreach and notifications**

- Signage
- Flyers
- Briefings
- Regular project update meetings
- Pop-ups
- Website updates





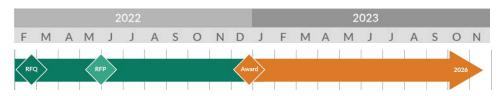


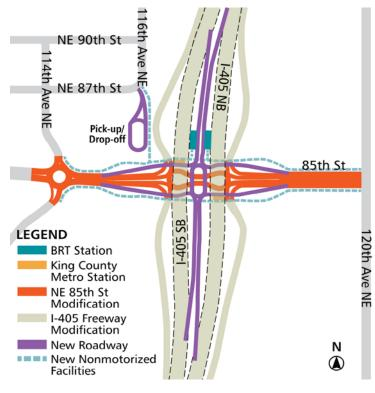
### I-405/NE 85th Street Interchange and Inline BRT Station Project

### **Description:**

- Constructs a three-level interchange with BRT station, direct access ramps, and local improvements.
- Builds an inline station to serve Sound Transit's BRT, and rebuilds local bus stops.
- Builds direct access ramps to the I-405 Express Toll Lanes (ETLs).
- Builds pedestrian and bike connections.
- Fully funded by Sound Transit.

### **Design-build contract delivery:**









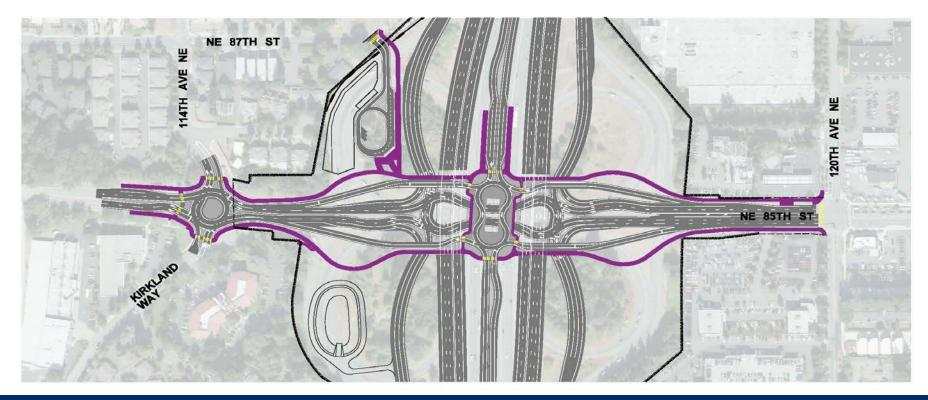
# **Design concept**







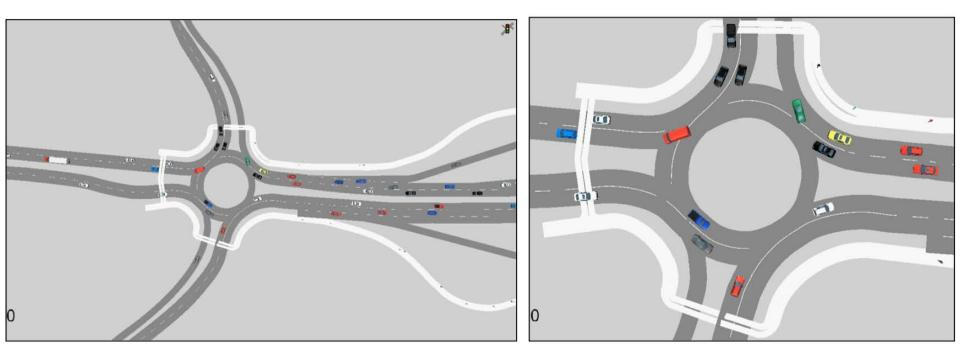
# **Bike/pedestrian facilities**







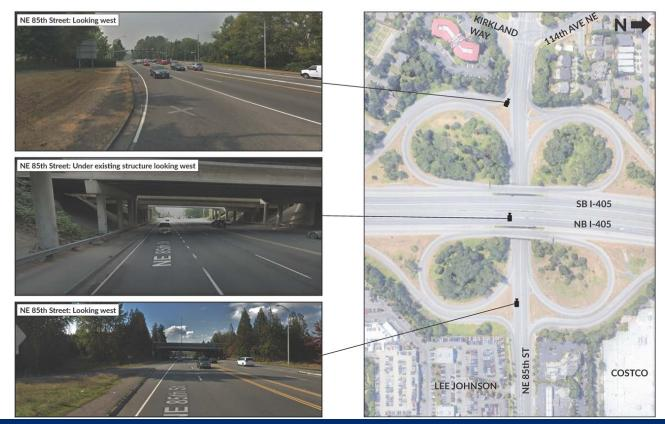
# **Roundabout operations simulation**







### **Existing infrastructure**







### **Nonmotorized access connections**







# **Person Trip Analysis**

### Person Trips are different than Vehicle Trips

- SOV Person Trip = one individual traveling in a single occupancy vehicle
- HOV Person Trip = one individual traveling in a shared occupancy vehicle
- Transit Person Trip = one person traveling on a bus
- Walk/Bike Person Trip = one person walking or biking

**One Person Trip = One Person** 





# **Person Trip Analysis**

· · · · · · · · · · · · · · · · · · ·							
Quadrant	sov	ноу	Transit	Walk/Bike	Total		
Northwest	830	230	140	240	1,440		
Northeast	3,920	1,280	700	1,350	7,250		
Southwest	1,650	460	390	440	2,940		
Southeast	3,380	1,120	610	1,080	6,190		
Total	9,780	3,090	1,840	3,110	17,820		
Quadrant	sov	ноу	Transit	Walk/Bike	Total		
Northwest	57%	16%	10%	17%	100%		
Northeast	54%	18%	10%	19%	100%		
Southwest	56%	16%	13%	15%	100%		
Southeast	55%	18%	10%	17%	100%		
Total	55%	17%	10%	17%	100%		

Table 3. 2044 Alternative A (No Action) PM Peak Hour Person Trips

Source: Fehr & Peers.

20-year forecast growth, full build-out of station area

- Includes all four quadrants
- Includes all modes
- PM peak hour
- Total count (existing+forecasted)
- Based on projected land use and density



Quadrant	sov	ноу	Transit	Walk/Bike	Total
Northwest	990	290	270	510	2,060
Northeast	3,780	1,130	1,070	1,840	7,820
Southwest	1,830	510	660	760	3,760
Southeast	5,800	1,790	1,940	3,100	12,630
Total	12,400	3,720	3,940	6,210	26,270
Quadrant	sov	ноу	Transit	Walk/Bike	Total
Quadrant Northwest	<b>SOV</b> 48%	ноv 14%	Transit 13%	Walk/Bike 25%	<b>Total</b> 100%
Northwest	48%	14%	13%	25%	100%
Northwest Northeast	48% 48%	14% 14%	13% 14%	25% 24%	100% 100%

Table 5. 2044 Alternative B (Preferred) with TDM PM Peak Hour Person Trips

Source: Fehr & Peers.

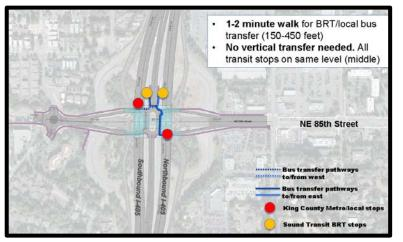
No Action vs Preferred Alternative Forecast Comparison:

- +2620 SOV person trips, -7% mode split
- +630 HOV person trips, -2% mode split
- +2100 Transit person trips, +4% mode split
- +3100 Walk/Bike person trips, +6% mode split



# **Transit connections**

- Both I-405 BRT STRIDE and local King County Metro (KCM) bus stops on same level.
- Convenient transfer environment with no vertical transfer to or from NE 85th Street.
- KCM's Rapid Ride K-Line will include a stop at NE 85th Street.









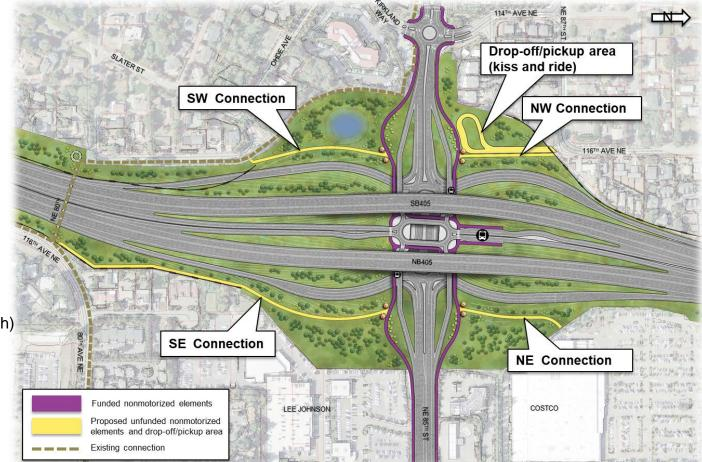
# Design-2019

#### **Funded elements:**

- Multimodal facility
- Three-level interchange
- BRT station/Local bus stops
- Direct access ramps
- Local improvements
  - Arterial
  - Ped/bike connections (85th)

#### **Unfunded elements:**

- 4 quadrant connections
- 1 pickup/drop-off facility







# Current Design

#### Funded elements:

- Multimodal facility
- Three-level interchange
- BRT station/Local bus stops
- Direct access ramps
- Local improvements
  - Arterial
  - Ped/bike connections (85<sup>th</sup>)
  - 1 quadrant connection (NW)
  - 1 pickup/drop-off facility

#### Unfunded elements:

• 3 quadrant connections







# Traffic analysis- 2025 AM peak hour

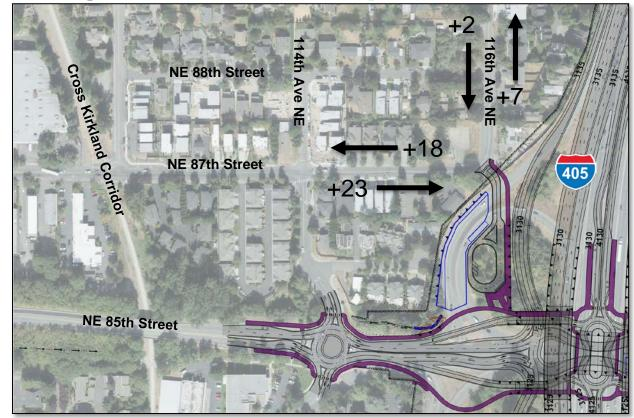


Additional peak hour trips due to the project





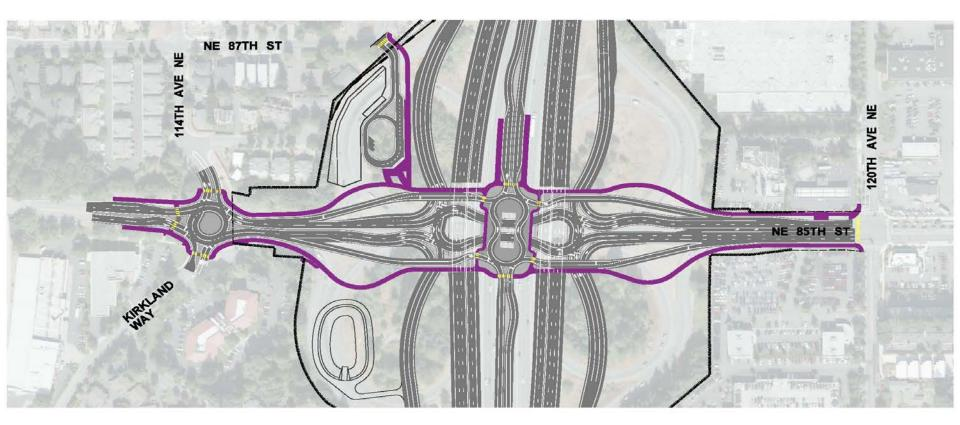
# Traffic analysis- 2025 PM peak hour



Additional peak hour trips due to the project











## **Considerations for Pickup/Drop-off (PUDO) Facility**

- Differences in quadrants
- Existing connections
  - o Vehicular
  - o Nonmotorized
- Missing connections
- Connection to CKC
- Proximity to BRT station
- Traffic and circulation patterns
- Access to/from
- ROW and other elements







# **Design-build process**







### **Questions?**

### WSDOT I-405/SR 167 Program

Samantha DeMars-Hanson Public Information 360-739-4314 I405SR167Program@wsdot.wa.gov

### **Sound Transit**

Ivonne Rivera-Martinez I-405 Bus Rapid Transit 206-553-3412 Ivonne.riveramartinez@soundtransit.org







# Thank you.



soundtransit.org
f Y O